Shetland's landscape has been shaped over millions of years by rain, wind, ice and waves. Weathering created soils that reflect the underlying geology and in turn influenced biodiversity, human settlement and agricultural practices. Archaeology reveals how our ancestors used different rocks for sustaining themselves, building and making tools and weapons. Today, Shetland's rocks are economic assets, providing Shaped by geology

Shetland's landscape reflects the varying nature of the rocks beneath. The hard granite of North Roe resisted erosion better than the neighbouring rocks. Today it stands above its surroundings as a plateau capped by Shetland's highest point – Ronas Hill.

Pettadale and Weisdale. Throughout Shetland the grain of the underlying geology can be seen in the North - South pattern of hills and valleys.

Thick vertical bands of limestone running through the central mainland were etched away by water millions of years ago to form the remarkable parallel valleys of

A glacial landscape

Over the past million years, ice has covered Scotland several times. Shetland's ice cap was never as thick as that on mainland Scotland and rather than carving deep trenches, like the glens of the Scottish Highlands, it scoured a landscape of low hills and shallow lochs. On at least one occasion, ice from Scandinavia pushed across what is now the North Sea to Shetland, bringing with it rocks - glacial erratic boulders - that can be traced back to Norway.

The influence of the sea

With huge amounts of water locked up in ice caps, the sea level was much lower during glacial periods. As the sea rose again at the end of the last glaciation, 10,000 years ago, it drowned the lower ends of valleys to form Shetland's characteristic voes (Inner Coast). In these sheltered waters you will find shingle bars, tombolos and even drowned peat.


a type of rock only found near Oslo in Norway

The Dalsetter erratic stone near Boddam is made of Tönsbergite,

Introduction

Shetland регітаg

Shetland's rocks tell a fascinating story of drifting continents and vanishing oceans, of ice ages and tropical seas, mountain building, deserts and volcanoes. This story spans more than half of the Earth's 4.5 billion year history.



Geology

Explore our Geopark

Geology

. UNESCO Global Geopark is managed by Shetland Amenity Trust. are intricately linked with the ground beneath our teet. Shetland such as archaeology, history, culture and biodiversity, all of which upon that by bringing it together with other aspects of heritage, geology may be their foundation, UNESCO Global Geoparks build responsibly for tourism, conservation and education. Whilst important rocks and landscapes, all of which are managed A UNESCO Global Geopark is an area with internationally What is a UNESCO Global Geopark?

What happens in UNESCO Global Geoparks?

the benefit of everyone. catalysts for community enterprise, innovation and business for and development, where people live and work. They act as Tourism: Geoparks are places of thriving responsible tourism

protection of our local environment. work in conjunction with existing designations to promote the or on farming practices. Instead, UNESCO Global Geoparks statutory protection and places no restrictions on development Conservation: UNESCO Global Geopark status does not offer


deepen our understanding of the world around us. discovery, contributing to environmental education that helps laboratories, where the stunning landscapes inspire learning and Education: Geoparks are outdoor classrooms and living



Shetland Amenity Trust for details оругідің рготестед - ріеазе соп SUGUINI ISISUI COUNCIF. COMENT Amenity Trust and funded by

This leaflet was created by She

funding partners do not accept responsibility for any errors in this leafle Whilst every effort has been made to ensure the contents are ac



Pink felsite dykes cutting through Lewisian rocks at Wilgi Geos, North Roe

Shetland's origins

and Laurentia collided with Norway and Europe. story of how this ocean disappeared when Shetland by an ocean called lapetus. Shetland's rocks tell the Laurentia (proto America) and separated from Norway vanish. 6UU million years ago, Shetland was joined to colliding as new oceans form or old ones shrink or Earth's surface, occasionally splitting apart or Our continents are not static but drift slowly over the

roots of this mountain range. Shetland is made up of rocks that once formed the mountains like the present-day Himalayas. Most of crumpled and forced upwards to form a range of collided these sediments, now turned into rock, were the sea bed around its edge. When the two continents layers of sediment - sand and mud - accumulated on seen in Shetland today. As the continent eroded, thick 2.5 billion year old gneiss rocks, some of which can be The heart of the Laurentian continent was made up of

interior occasionally held short-lived lakes. Heat years ago, created a super-continent whose desert The continental collision between 500-430 million

the desert plains. volcanoes that spewed lava and ash onto forced its way up to the surface, creating deep in the crust and the molten magma trom deep in the planet melted rocks

kilometres of sediments forming the but led to the deposition of several , belief brieflerd for Shetland failed, niege friede finb of beinf eivenibriebe bre About 300 million years ago, Laurentia

to Scotland as part of Scandinavia and Europe. occurred west of Shetland, leaving Shetland attached million years ago the rift opening the Atlantic Ocean North Sea basin, which now contains the oil fields. 60

Ollaberry

Folded rocks at

us with building materials, minerals, oil and gas.

Geology is more than just rocks and history: it affects our landscape, wildlife, history, culture, and economy. This leaflet gives a taste of how geology has contributed to the Shetland we see today.

The Walls Boundary Fault cuts through the cliffs at Ollaberry and is part of one of Europe's major tectonic features, the Great Glen Fault, Rocks on either side of the fault have slid more than 100 km

Only older valleys, carved by ancient rivers at a time when Shetland was part of a much larger land mass, run east and west across the grain of rocks. Perhaps the oldest of these cuts through the Clift Hills at Quarff. First formed 400 million years ago, it was filled in with desert sands, and then re-excavated more recently by ice.

A STORE THAT IS NOT

The tombolo at St Ninian's Isle

This gentle coastline contrasts dramatically with the Outer Coast with its spectacular high cliffs plunging steeply beneath the sea.

Shetland's Outer Coast - cliffs at Lang Ayre, Northmavine,

plunging steeply beneath the sea.

Polished Lewisian Gneiss from Hamnavoe, Yell

1 2.5 billion year old *Lewisian gneiss*, found in Northmavine and Yell, is Shetland's oldest rock - half the age of the Earth itself. Since it first formed it has been metamorphosed - heated, folded and recrystallised - many times by massive earth movements. Lewisian gneiss also occurs on the north west coast of Scotland and in the Outer Hebrides, including the Isle of Lewis from which it takes its name.

The island of Yell and parts of central mainland are composed of Moine rocks. Originally laid down 1000 million years ago as thick layers of sand and mud in the sea on the edge of the American continent, they were metamorphosed when Scandinavia, Europe and America collided. Heat and pressure welded the grains of sand together to form quartzite and changed the mud to *schist* containing new minerals such as shiny flakes of mica and deep red grains of garnet.

Examples of folded rocks - Dalradian schists at Ollaberry

😢 The rift that initially opened along the North Sea 300 million years ago is of major importance for Shetland. Marine sediment that slowly filled the rift contained remains of billions of tiny creatures that would eventually give rise to North Sea oil. Today, this oil travels by pipe under the sea to Sullom Voe - Europe's largest oil terminal - where it is loaded onto ships for export. This terminal began operating in 1978, and remains a large source of employment for Shetland.



Sullom Voe Oil Terminal

Hot water trapped in the Earth's crust dissolved minerals from the rock. Escaping through fractures, the water cooled again and the minerals crystallised out to form hydrothermal veins that criss-cross Shetland's rocks. Many contain interesting minerals and metal ores, but only one, at Sand Lodge, proved rich enough to be mined commercially for iron and copper ores.



Sand Lodge mine, Sandwick, which operated sporadically between 1790 and 1929


Where magma found its way to the Earth's surface, it erupted to form volcanoes. At Eshaness, the sea has carved away the flank of an ancient volcano exposing layer upon layer of lava and volcanic ash in the cliffs. Papa Stour too is formed of volcanic rock, but it is mainly pink *rhyolite* lava, rather than the dark purple andesite of Eshaness.



The fertile limestone grassland at Whiteness

3 By 800 million years ago when the Dalradian rocks began to be laid down sea animals with calcium carbonate shells had not evolved. The limestones in central Shetland were formed by bacteria and calcium combining with carbon dioxide from the atmosphere. This led to global cooling and ice ages. The limestones produce Shetland's most fertile soils in the Tingwall and Weisdale valleys and were burnt to make fertiliser and lime for the building trade.

Chromite bands in serpentinite, Hagdale, Unst



🔮 As America drifted towards Scandinavia, most of the floor of the lapetus Ocean sank into the Earth's interior, but a fragment was trapped between the colliding continents (an ophiolite). The unusual serpentinite rocks of Unst and Fetlar are a relic of this vanished ocean floor, giving rise to a strange landscape of peat free rusty-brown crags, flower-rich heathland and bare gravel that supports rare plants. They also contain rare minerals such as chromite - a chromium ore, which was mined in Unst for over a century.

The unique Funzie conglomerate, found on the island of Fetlar



5 The deformed conglomerate rocks at Funzie, in Fetlar were distorted by massive earth movements involving the emplacement of the ophiolite, which stretched the pebbles into 'cigar' shapes.

Beds of conglomerate, South Mainland



6 A desert basin surrounded by high mountains lay at the heart of the new super-continent. To the north of Lerwick, beds of *conglomerate* - a rock made up of water-worn pebbles - show where mountain streams spilled onto the desert plain. Further south between Brindister and Quarff, similar rocks made of angular fragments, known as *breccia*, were once banks of scree that cloaked the mountainsides.

Did you know Shetland is a UNESCO Global Geopark? Our amazing Earth Heritage is of international significance! Find out more at www.geoparkshetland.org.uk

Layers of lava & volcanic ash along the Eshaness coastline

The granite upland of Shetland's highest point, Ronas Hill

9 Meanwhile, deep in the crust, molten magma melted during the continental collision forced its way upwards. Some cooled and solidified before it could reach the Earth's surface to form coarse crystalline rocks such as the granite of Ronas Hill.

Walls Boundry Fault

Fossil fish, South Mainland

Rhyolite / Andesite

Lewisian gneiss

Dalradian rocks

Moine rocks

Serpentinite

Conglomerate

Sandstones

imestone

Granite

Promote sustainable development in partnership with local communities and geoparks from around the world.

Shetland UNESCO Global

Conserve Shetland's rich

Raise awareness of Shetland's

natural and cultural heritage

geology and its links with

Geopark aims to:

geological heritage

8 Beyond the mountains, the streams merged into slow-moving rivers that laid down thick beds of red. brown, and grey sandstone that now make up the southeast Mainland and Walls peninsula. A few primitive plants grew along riversides, but otherwise the land was barren and, with no roots to bind it, the sand was blown into dunes by the wind.

At several places around the coast, fine sediments containing fossil fish mark periods when the climate became wetter, and for a few thousand years the desert basin became a lake, populated with aquatic life. These sites are protected by law. Please do not attempt to remove any fossils from the bedrock.

Sloping sandstone beds, Broken Brough - an indication of ancient sand dunes